

Knowledge Sharing:Cork's Urban Heritage Heritage on your Doorstep

22nd September 2020

What is Heritage?

The physical evidence of a story

-Who we are

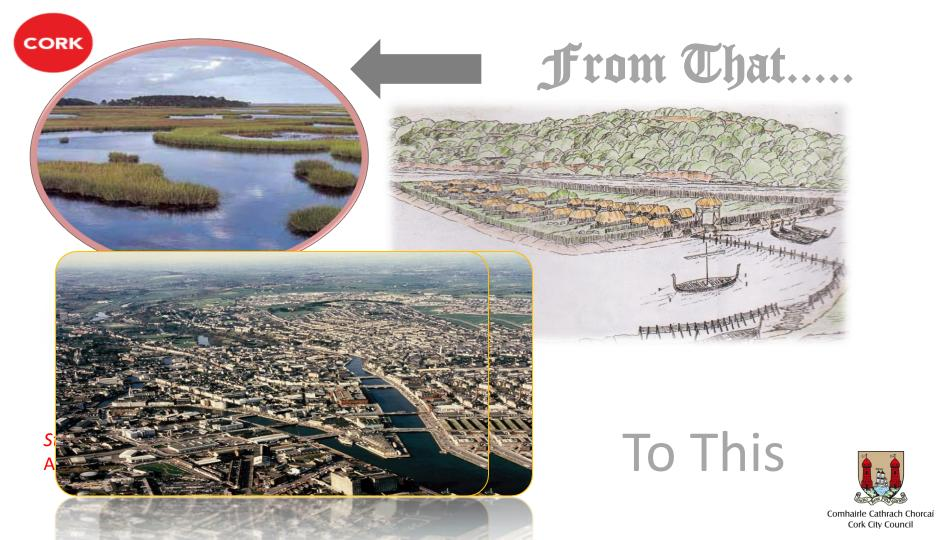
-Where we came from

-Where we might be going




The Heritage of Cork City maps and mirrors the varied and continuous changes in Cork and its citizens from the Vikings through the Victorians to the modern day.



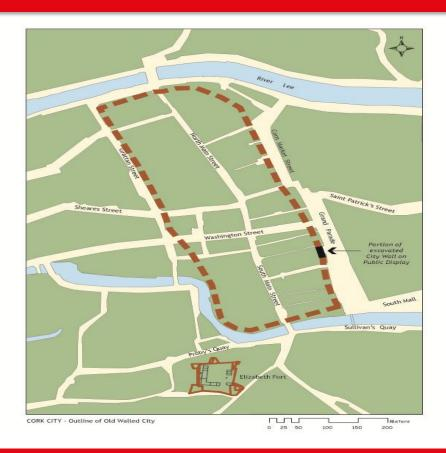


Medieval Origins





Cork – A Walled City







CORK Medieval City Wall Grand Parade




Comhairle Cathrach Chorcaí Cork City Council



CORK Red Abbey










Red Abbey

- Built by the Augustinians in 1270 to 1288
 Last remaining relic from the Anglo-Norman era
- A wealthy abbey in its day, owning two watermills and a salmon fishery near South gate Bridge
 Used during the Siege of Cork in 1690
 - Used as a sugar refinery in the mid-eighteenth century
 Accidently burnt down in 1799
 - •Ruined Bell tower remains today





CORK Huguenot Cemetery, Carey's Lane Before Restoration







CORK Huguenot Cemetery






Huguenot Cemetery





CORK Christ Church, South Main Street



- Holy Trinity
- Parish Church of Hiberno-Norse Cork
- Present Church dates to 1726
- Crypt (older, medieval elements)
- Associated Graveyard





CORK Christ Church Before Restoration













CORK Christ Church After Restoration





Christ Church Crypt – Before Restoration










Christ Church Crypt - Viewing Box After Restoration







Fenn's Quay





Frank O Connor House, 84 Douglas Street









CORK

But Heritage is not only about architecture...



Look up and around......









Sign on Pembroke Street



Mayne's Pharmacy





North Main Street Medieval Laneways







Armorial Plaque and Information at The Raven South Main Street









Madraí Water Trough



- Madraí Water Trough
- Located at 124 St. Patrick's Street, near the Fr. Mathew statue
- Sculptor Seamus Murphy commissioned by the owners of a restaurant at this location in the 1950's to carve a trough for the patrons dogs.

Comhairle Cathrach Chorcaí Cork City Council



CORK Canon, Grand Parade








Title to go here

- •Cast-iron cannon gun protruding vertically from the pavement outside Bishop Lucey Park on the corner of the Grand Parade and Tuckey Street.
- •During the 2006/7 survey, t retained in situ and incorporate Parade Streetscape Renewal Sch
- •The surface paving around t reduced as part of the scher cascabel, and base ring are cleatop of the bollard.





Standing Stone Ardmahon Estate





Standing Stone, Ardmahon Estate

Standing stones known as Dalláns or Galláns in Irish, are intriguing simple monuments.

They probably functioned as prehistoric burial markers, commemorative monuments associated with ritual, meeting places or indicators of routeways or boundaries and date from the Bronze and Iron Ages (c. 2400 BC - AD 500).

They consist of a single stone which has been deliberately set upright in the ground, and usually have their long axis orientated on a north-east-south-west orientation,

Standing stones are widely distributed in Ireland, with over approx. 300 recorded in County Cork (Power, 1992).

