



Knowledge Sharing:Cork's Urban Heritage Cork City's Burial Places

27th October 2020 Ciara Brett, Archaeologist



Significance of Burial Places


- Provide information on the archaeological and historical development of a place
- Enhance our knowledge of past societies
- Physical feature in a city's landscape
- Cultural and Social Value
- Honoured place for the dead
- Tranquil public place for the living



Cork City's Burial Places Study

 Study prompted by an increase in planning applications in or adjacent to burial grounds

- 1999/2000 research commenced
- Funded by the Urban and Village Renewal Scheme and the Heritage Council



Cork City's Burial Places Study



- 41 graveyards outlined
- 24 based on documentary/cartographic sources
- Vary enormously in shape, preservation, size and style

Types of Burial Grounds in Cork City

Graveyards associated with Churches

Churches with vaults/crypts

Private burial grounds (e.g. religious communities)


Mass graves

Modern Cemeteries

Condition of Burial Grounds

- Amenity Areas (church/graveyard no longer places of worship)
- Landscaped Site

- Buried beneath buildings
- Inaccessible (private property)
- Extend beyond current boundaries



Cork City

Developed on a marsh

Hiberno-Norse

Medieval Walled Town

Expanded 18th &19th centuries

- Early Christian MonasticSettlement
- Hiberno-Norse Parish Churches
- Anglo-Norman Monastic Orders
- ■18th Century Church Re-Building
- Non-conformist
- ■18th /19th Century Religious Orders



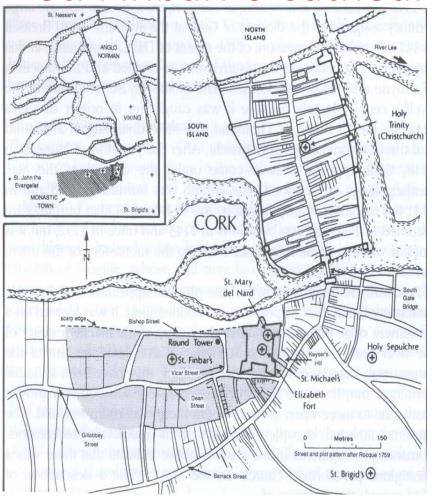


Monastic/Early Christian Settlement

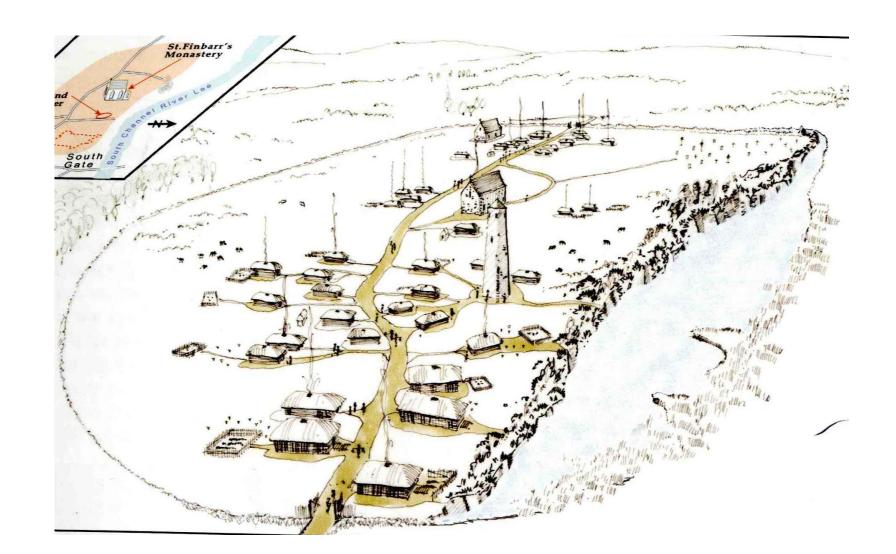
- St. Fin BarreOrigins of the city
- Gillabbey Area
- Ringforts
- Souterrain



St. Finbarr's Cathedral




- Monastic Settlementc.682 AD
- Cathedral designation12th Century
- Topographical and cartographic evidence
- No archaeological evidence...as yet!!!




St. Finbarr's Cathedral

1735

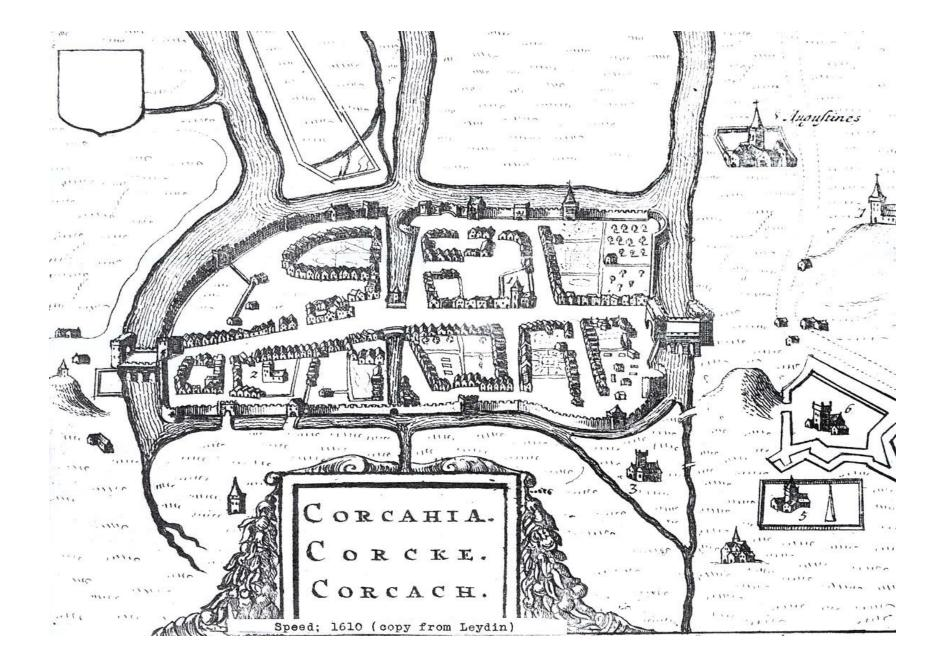


1865 Burgess Cathedral










Medieval Parish Churches – Holy Trinity (Christchurch) and St. Peter's






Anglo Normans 13th Century Establishment of New Religious Orders

 Typical features of a monastic settlement

Church

Domestic Buildings

Burial Grounds



Extract from Speed 1610

Red Abbey



- Only Upstanding Medieval Monument
- Late Thirteenth Century, Tower 14th Century
- Devolved 1541
- Friars occupation 1641

Red Abbey

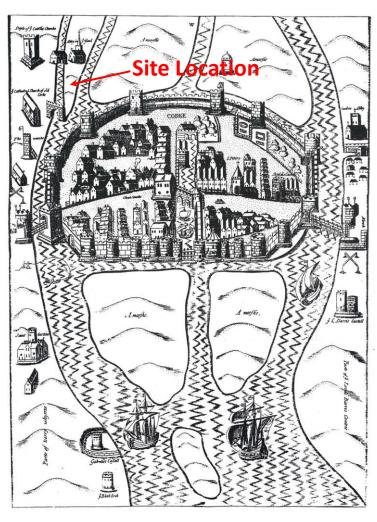


Arch at 23 Dunbar Street

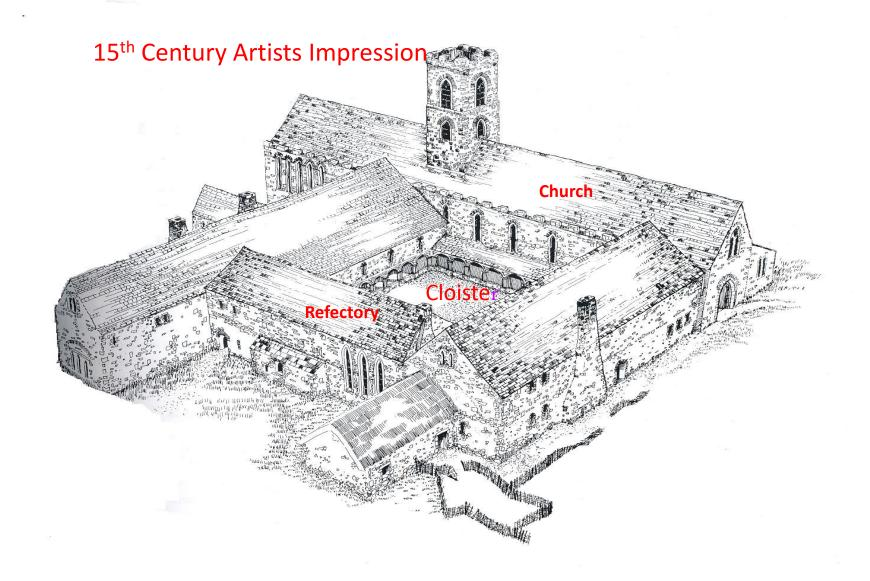


Skeletal remains

Dominican Priory Crosses Green



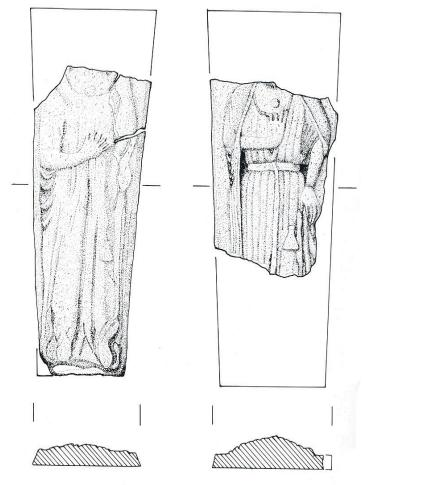
- The Dominican Priory in Crosses Green was founded by Lord Philip de Barry in 1229.
- The priory was excavated in 1993.
- Dominican order relied on alms from local population.

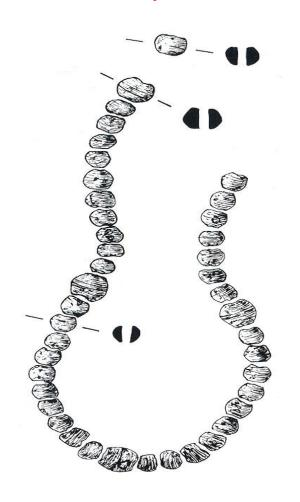


Dominican Priory Crosses Green




Artefacts from Dominican Priory

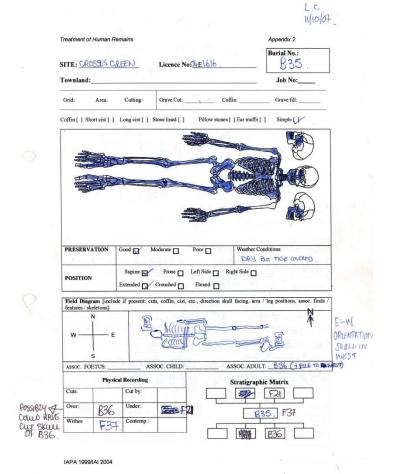








Skeletal Recording Sheet



IAPA 1999/IAI 2004

Treatment of Human Remains

				-5-4	
COLOUR PHOTO SLIDE	# 248 2m2		HOLLING ICOLD	No. of BAGS:	-0:0:0
PHOTO	#316-320.		ASSOC. FINDS	UNDER RIGHT HUI	-IPRIAS
	ROLL No.	PRINT No.			
PLAN No'S::	PUPN #9	1000 (0	ENVIRONMENTAL SA	MPLES:	148711
DOD HYPERK	2 10 RE 0000	HANK IN ES	+ SAME REMAINS OF ME STONES AT BOTH SID	K AC 835 BORDELL	THE PRETOF FIRM
WITH VEIL	ERRY 394995	PHE RETWEE	U LEGS OF B35.		00
	ription / Commer		85. 636 PENS AT	835 PRET .	
Additional Descr	intion / Commer	ųz.			
Position of Feet:	STRAIGHT L	NORR LEGS.	7		
T CONTROL OF TAPIN	DO PRIEIO	using cian	THE PASLED TOWN	VIOLETTO	
Position of Right	Ica. Eracul.	Lat elich	MILL BANGLED TOTAL	DONE LEET LEG	
Position of Left L	c8: EXTENT	SXTENIOEO	STRAIGHT		
r osmon or ragin.	Cana: NOT VEL	אבן שמוניות ב	ULO BE NEAR LEST	ELEXUM :	
Position of Right	Hand. Free 1 ch	110.015 0115	THE PERIOD INCH	wi low.	(
Position of Left H	and: LEFT H	AND RESTIN	JE AT PELMS-HIP JO	INT	
comon or 140	TORSO AF	DIE PEURS	N WITH FOREBRIM	I VOKOS	
Position of Right	Am. CI EVET	OT GRA	WITH EADEDDIN	HEE & COOSE	-
	TIM: PROXIME	2 HUMPRUS	MISSING FAREARY	EXTENTED KT S	JE.
	THE STATE OF THE S	CHINAINI I	Acat Inguisiana au	alicut u umasa	-6
Position of Skull:	FRACH PARTIE	COANTINA	POSITIONED STE	PAICHT PT MANDIA)E
		-			
878, 1. mac	Sacium X,	PP 1 room 199	Sales (appears):		
Skull: 7,898	Sacrum: 2,		Other (specify):		
	Sacrum: 2,	BS: 1,7			
				1 5)=	_
					4
			\(\begin{align*} (\pu 5) \\ \o2 \\ \o3 \\ \o3 \\ \o4 \\ \o5 \\ \o) L	/ @] (*)
				<u> </u>	<u>/</u>
			\$0cm (F5)	[£	/ R)
			31cm 100cm (F5)	[6	() () () () () () () () () ()
			31cm 100cm (F5)	[6	() () () () () () () () () ()
	314:	BS: 1°	31cm 100cm (F5)	[£	(R)
		BS: 1°	31cm 100cm (F5)	[6]	**
	314:	BS: 1°	3icm (35c) 50cm (F5)	[6]	()
	314:	BS: 1°	31cm 100cm (F5)	[6]	() () () () () () () () () ()
	314:	BS: 1°	3icm (35c) 50cm (F5)	[6]	
	314:	BS: 1°	3(cm) (32m)	2	A R
	314:	BS: 1°	3icm (35c) 50cm (F5)	2	

Poor Preservation
















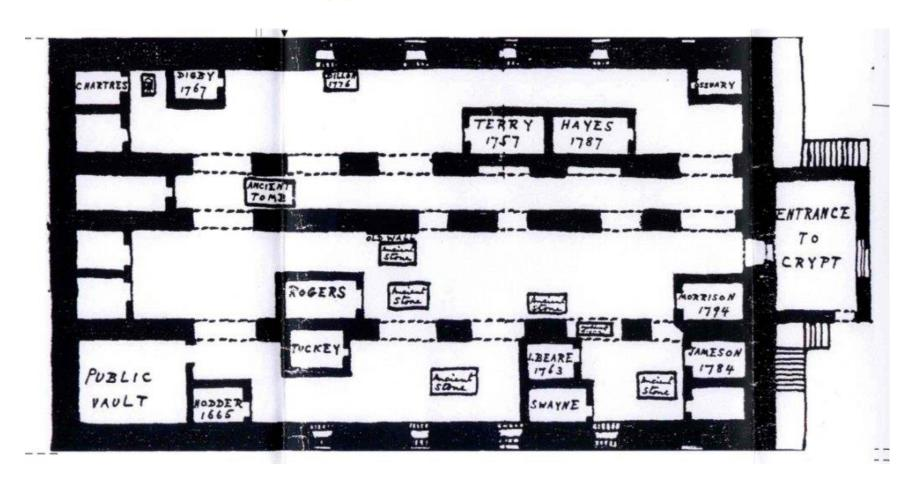


Christchurch South Main Street

- Holy Trinity
- Parish Church of Hiberno-Norse Cork
- Present Church dates to 1726
- Crypt (older, medieval elements)
- Associated Graveyard



Christchurch Crypt



Christchurch Crypt














Memento Mori...Symbolism



The Modest Man 16th
Century


Be mindful, O man, since

Death tarries not; for when

thou diest, thou shalt inherent

serpents, and beasts and

worms

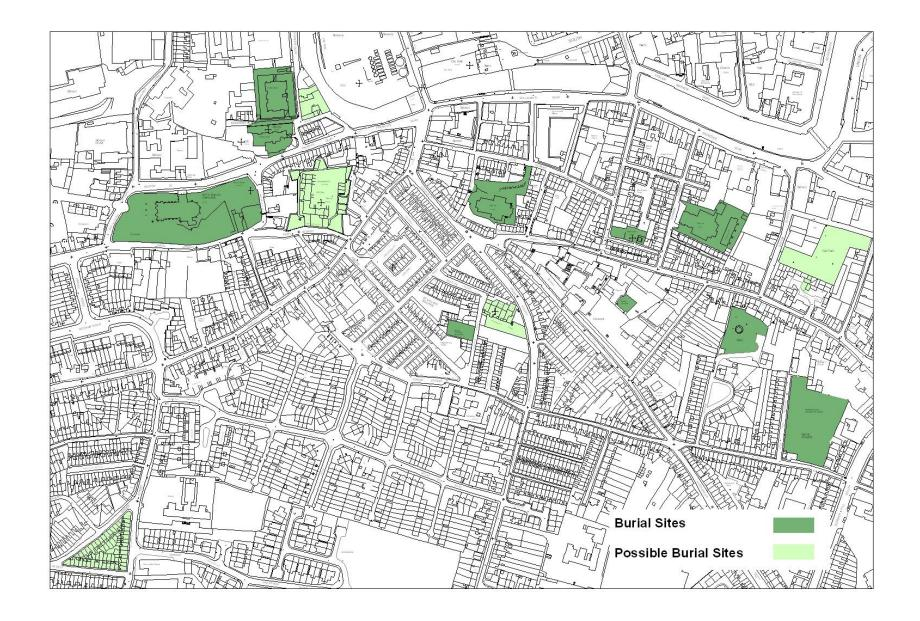


Burials and Graves


Medieval Period

Extended Humation
Simple earth-cut graves
Stone-lined graves
Wood-lined Graves
Tomb effigies
Carved slabs





St. John's Park

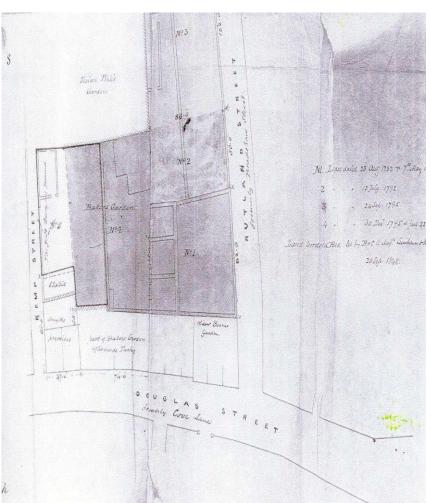


Church of St John the Baptist

- Possible site of the remains of the church ..south-eastern area?
- Offer to become a tenant and to take away all the headstones at a penny a piece
- 18th Century Headstones

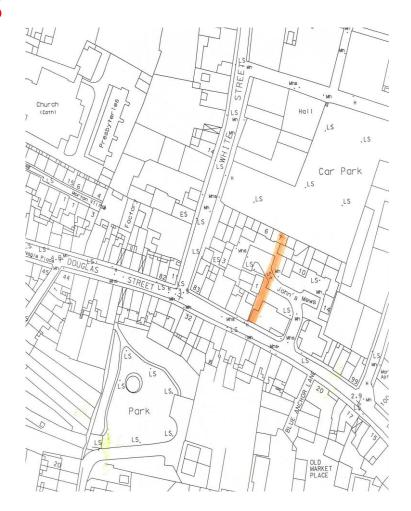
Jewish Burial Ground





Jewish Burial Grounds

- Associated with 18th
 Century Sephardic Jews
- 1725 *Shochet* and Cemetery
- Existing Jewish Community, late 19th Century Lithuanian Origin



Burials and Graves

Post- Medieval

Earth-cut coffins

Inscribed slabs

Elaborate Tombs


Mausoleums

Crypts---burials were not interred

Coffins stacked in locked chambers



Huguenot Cemetery, Carey's Lane



- 300 Settlers in Cork
- Church on Lumley Street (now French Church Street)
- ■1733 Graveyard
- Later Methodist Church Built
- Only a small portion of the graveyard remains

Huguenot Cemetery





Excavation at Huguenot Cemetery

- Long complex Planning issue spanning over 20 years
- Site purchased by Cork City Council
- Limited excavation





Huguenot Cemetery Restoration







Temple Hill



Temple Hill, Ballintemple



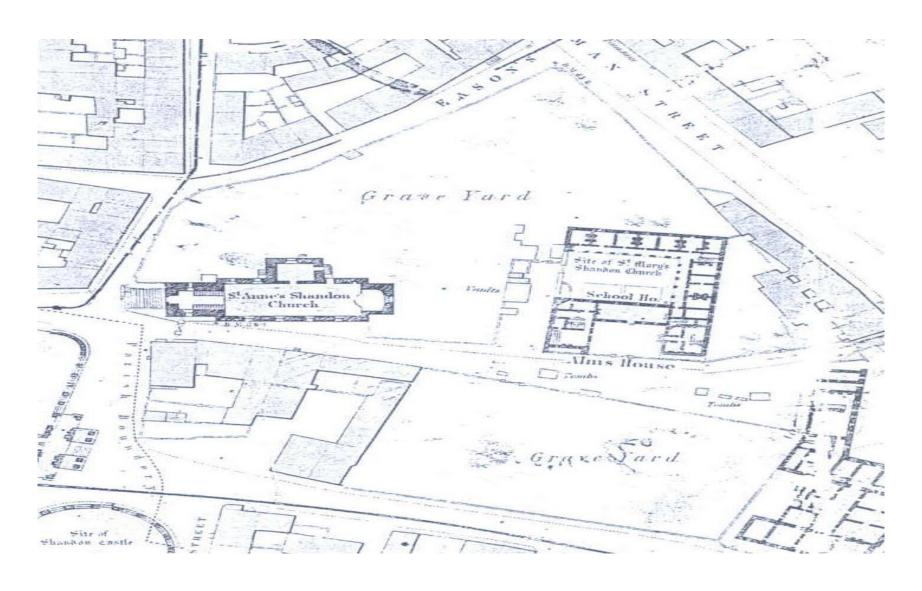
- Protestant and Catholic
- No ownership
- Late 18th century
- Baile na Teampaill
- ■Boreenamanna Road
- Knights Templar(Lewis and Windele)

St. Anne's Shandon

- Earliest reference to the name Shandon occurred c. 1223-30 when it was recorded as a borough
- Site of earlier St. Mary's Church
- St. Anne's Church 1722, tower heighted in 1749




St. Anne's Shandon 1869 OS Map





St. Anne's Shandon















St. Anne's Shandon Crypt







St. Anne's Crypt





Archaeological Excavation at Shandon





Burials







Ardmahon Standing Stone





Military Cemetery





- Collins Barracks (formerly Victoria Barrcks) 1806
- 1849 Graveyard

Burial Grounds Layout

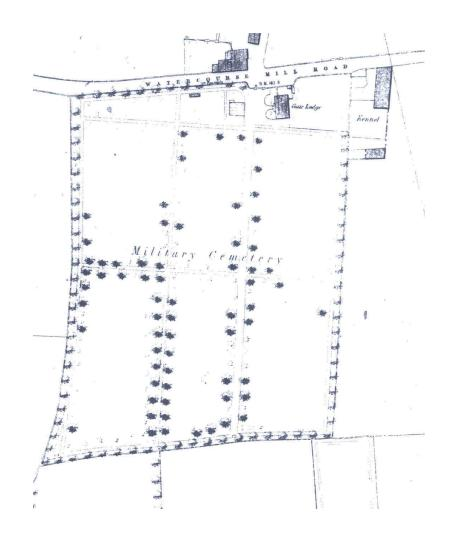
• Relatively random arrangement of east facing gravestones

• Space in churchyards ran out

• Formation of urban cemeteries like those at St. Joseph's and St. Finbarre's ---- places to visit

Burial Grounds Layout

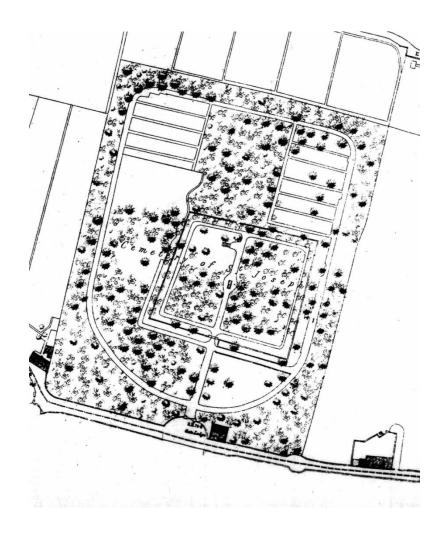
 Highly formalised, planned layout of paths, roads and landscaping




St. Joseph's Cemetery, Tory Top Road







Anti-body Snatching Grill



Monuments in Graveyards

- Alignment east-west
- Head facing west
- Earlier stones----heavily decorated, distinctive, artistic and cultural value
- Complex architectural decoration, reminders of death, trade symbols, detailed inscriptions

Monuments in Graveyards

- Flat or Recumbent
 Graveslabs
- Effigal Tomb

Table tombs

- Chest Tombs
- Altar Tomb

Headstones

Wall Monuments

Obelisk

Vault











Graveyard Setting

Significance
 Historical, Archaeological, Social, Natural Heritage

Condition

Illusion of permanence is deceptive.....climate, pollution, vandalism






Care and Conservation of Graveyards

Preserve historic setting

Assess monument condition

 e.g. Tilting headstones, exposed base stones

SEEK ADVICE



Thank You

